













MED4EBM Results & Achievements in Kneiss Islands Natural Reserve

Dr. Amel Bellaaj Zouari

Regency Gammarth Hotel, Tunis, Tunisia – September 21st, 2023



















Kneiss Islands Natural Reserve















1993

Natural Reserve.

2007

Wetlands of International Importance under the Ramsar Convention

2023

A future MPA, Marine protected areas.

SPAMI, Specially Protected Areas of Mediterranean Importance

2001

IBA, Important Bird Area.

2009









General Directorate of Forestry – DGF

General Directorate of Fishing and Aquaculture – DGPA

Kneiss Managers Coastal Protection and Planning Agency– APAL

Local authorities
Delegation & Municipality
of Ghraiba









Wetlands


Supratidal mudflats



Sea Schorres



Intertidal zones



Tidal channels



Avifauna









■ MED4EBM



Main Economic Activities














MAIN RESULTS & ACHIEVEMENTS











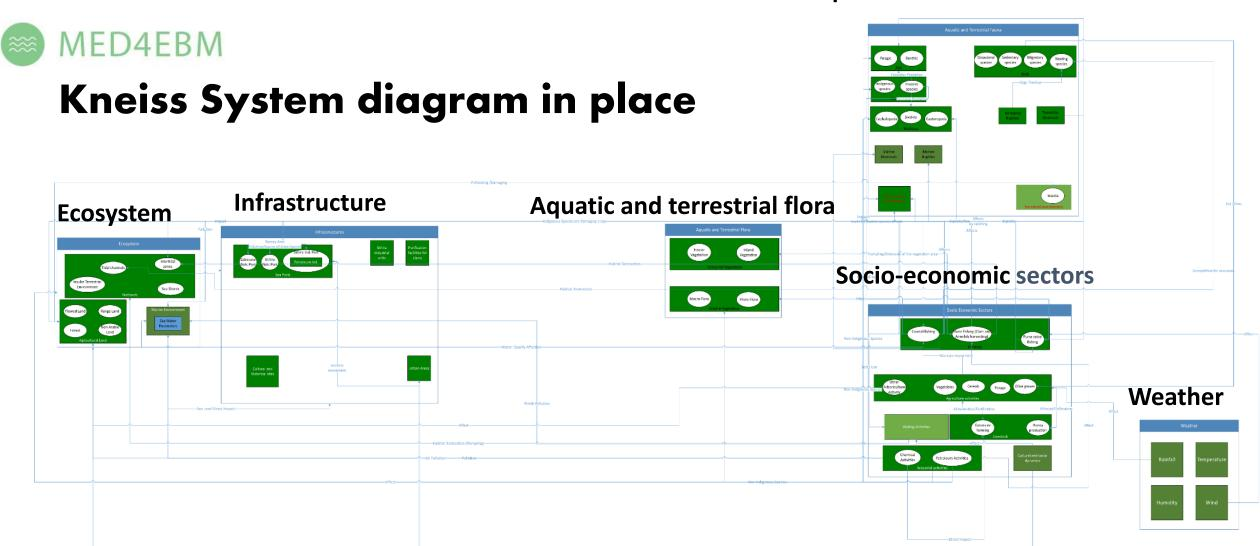
System diagram **Database EB-ICZM-DSS tool** ICZM Management/governance protocols **Monitoring protocols**







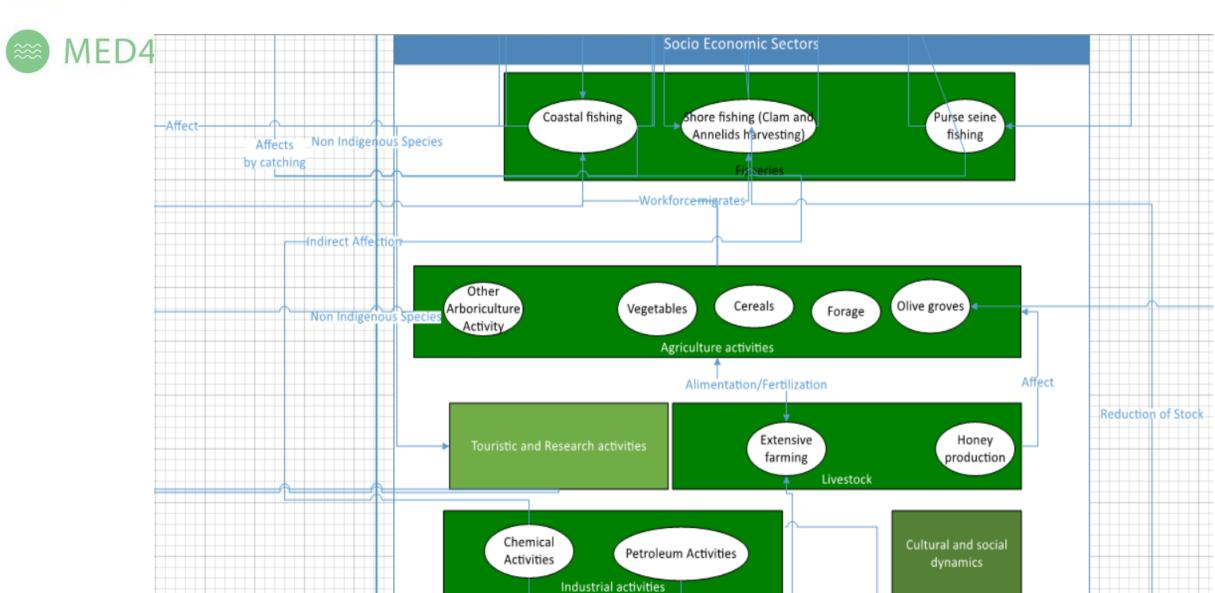
Aquatic and terrestrial fauna



















Database implemented for Kneiss Islands



(1)

To feed the system diagram, data were collected from different sources.



(2)

Data were filtered, cleaned, standardized.



(3)

Data are stored in an SQL Database Management System where all the tables were homogenized in one database dedicated for Kneiss Islands.



(4)

SQL queries
were executed
in order to
restructure the
data and adapt
them to their
respective
indicators.



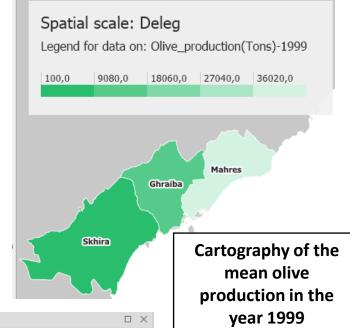




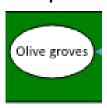
The EB-ICZM-DSS tool was implemented



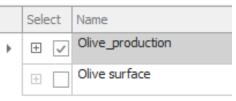
- Decision Support System
- Data visualisation
- A plateform for data sharing for a better decisionmaking

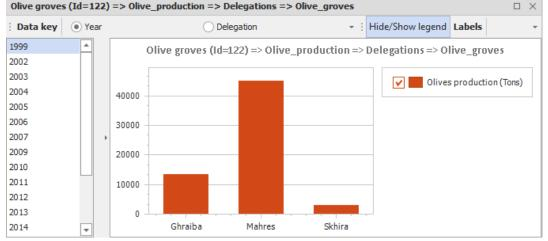


Subcomponent



indicator





Graph for the olive production in the year 1999







Development of ICZM Management/governance protocols Monitoring protocols



(1)

Analysing data using ISP software with stakeholders involvement



(2)
cause/ effect
analysis was
preformed to
explain the
relations and the
interactions

between data



Define ICZM
initiatives by
identifying the
problems
between sectors
and
(sub)components
and proposing
the solutions in a
form of
governmental
protocols and
management
actions

(3)



decision making process: field campaigns were carried on in order to sample missing important data

(4)



wetlands' abiotic parameters was elaborated

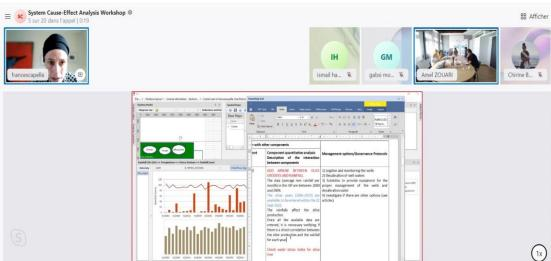




























Communication & Visibilty



Over than 150 publications on social media (Videos, publications, articles, ,,,,,,,)

Six awareness & sensitization events



Over than 2900 communication materials designed, produced and distributed

Kneiss Islands Ghraiba



Various Target Beneficiaries were involved (Local population, Kneiss managers, institutional stakeholders, researchers, university teachers, NGO,...)





















Water migratory birds in Kneiss islands

"Let's promote kneiss birds"









Economic activities in Kneiss islands:Towards sustainable management of resources

















World Cleanup Day in kneiss islands













Eight Capacity and competence building trainings







Ecosytem Approach to Fisheries (EAF)

Geographic Information
System with ESRI
technology training

Training on the identification of species landed in Tunisia









MED4EBM



- Development of a communication plan & strengthening of interpersonal communication skills within MED4EBM project team
- Time management and interpersonal communication









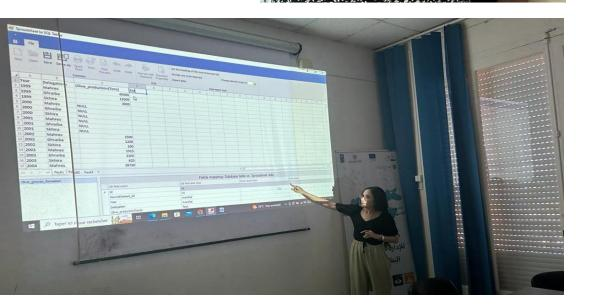








Mentoring and coaching on the EB-ICZM-DSS application













Synergy & MED4EBM promotion

SHAREMED First Capitalisation Workshop

Designing the future system of observing systems to assess and addresses environmental threats to the Mediterranean marine ecosystem

14&15 décembre 2020

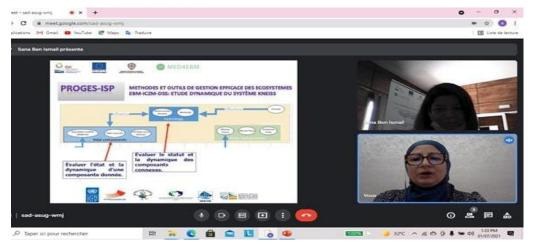








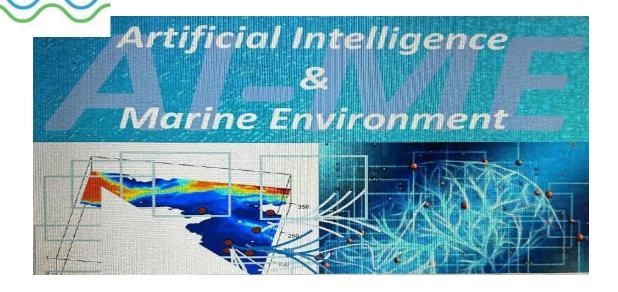




COMMON project training
on "Integrated Coastal Zone
Management"

1er juillet 2021

PROGES-ISP Gestion écosystémique intelligente des îles Kneiss 02 mars 2023











Target Beneficiaries

Local population

Farmers, Fishermen, clam collectors and childrens (≈600 pupils from five Primary schools)

Local Authorities and Institutions

Delegation, Municipality, House of culture Ghraiba

Kneiss Islands managers

CRDA, APAL & DGF

Public Administrations and Organizations

APIP, UTAP, AVFA, Fishing Groups

Universities and Research Institute

INSTM, Faculty of Sciences of Sfax and Gabès

NGOs

APNES, ASCOB/Syrtis, ACG, NGB, Marine Scout Sfax









Participatory Approach Target Beneficiaries & Staekholders

Local population

Farmers, Fishermen, clam collectors and childrens (≈600 pupils from five Primary schools)

Local Authorities and Institutions

Delegation, Municipality, House of culture Ghraiba

Kneiss Islands managers

CRDA, APAL & DGF

Public Administrations and Organizations

APIP, UTAP, AVFA, Fishing Groups

Universities and Research Institute

INSTM, Faculty of Sciences of Sfax and Gabès

NGOs

APNES, ASCOB/Syrtis, ACG, NGB, Marine Scout Sfax

